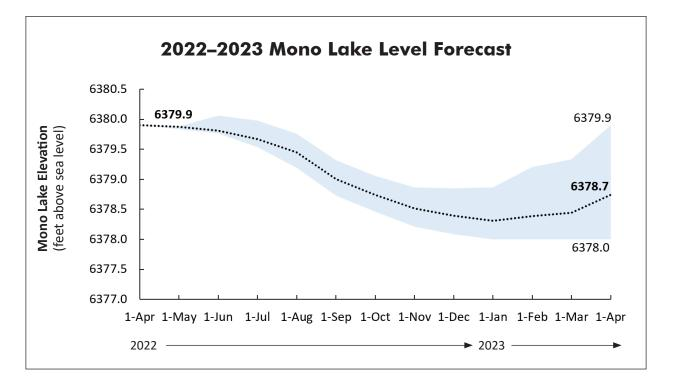
## 2022 Mono Lake Level Forecast

Prepared by the Mono Lake Committee, April 1, 2022

It is the third year of California's ongoing drought. At Mono Lake the past runoff year was classified as "Dry" and due to very dry weather conditions throughout most of the year, Mono Lake fell 1.4 feet to 6379.9 feet above sea level by April 1, 2022.

April 1 is the start of the 2022–2023 runoff year; DWP's preliminary runoff classification is for a "Dry" year type. The graph below shows the range of likely Mono Lake elevations for April 1, 2022 to March 31, 2023. The range of projections is produced by the Mono Lake Committee's modeling of hydrologic sequences using some of the driest years in the historical record.

This forecast shows that the most probable lake level, with 1990 climate, for March 31, 2023, is 6378.7 feet above sea level.



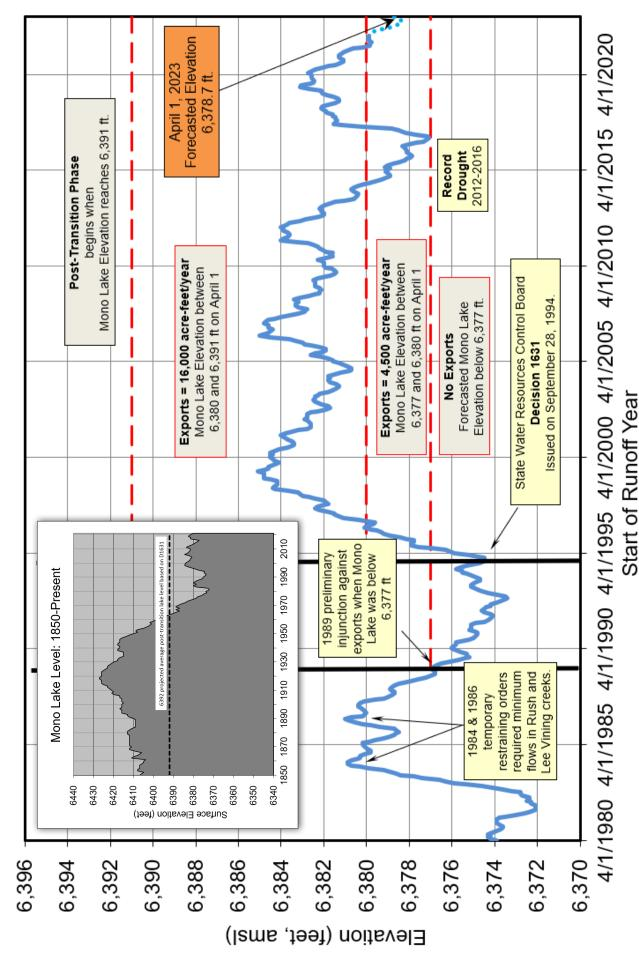
## **Reference lake levels**

- State Water Board mandated lake level to protect Mono Lake: 6392 feet above sea level.
- Lake level rise from April 1, 2022 needed to achieve the mandated level: 12.1 feet.
- 6380' triggers reduction in DWP's surface water exports from 16,000 to 4,500 acrefeet this year—a limitation designed to slow further decline of the lake level.



Mono Lake Committee monolake.org (760) 647-6595

## Mono Lake Elevation

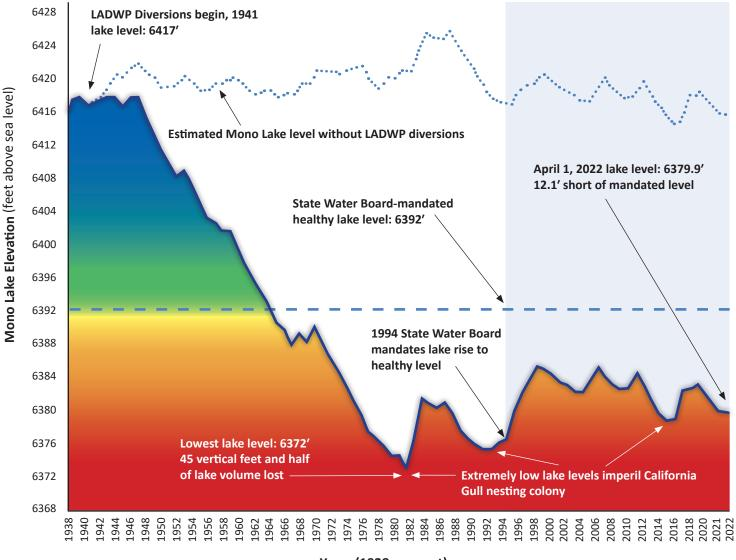


Mono Lake Committee monolake.org (760) 647-6595

Page 2 of 3

**Mono Lake Surface Elevation** 

12.1 vertical feet below State Water Board mandated level



Years (1938–present)



Mono Lake Committee monolake.org (760) 647-6595